MARKHAM – OVERVIEW

Topics Covered

- 1. Process Overview
- 2. Vicinity & Planning Areas Map
- 3. Mapping Error Maps
- 4. Analysis



College Town. Lake Town. Your Town.

MARKHAM – PROCESS OVERVIEW

Map Amendment Process (DPO 14.21)

- 1. Application/Components
 - Proposal Description
 - Planning Areas Map
 - Contact List
- 2. Application Deemed Complete (Town is Applicant)
- 3. Staff Analysis
- 4. Public Notice Board of Commissioners Meeting
- 5. Board of Commissioners Public Hearing, Jan 10 (30 Days PB Decision)
- 6. Planning Board Recommendation, Jan 30
- 7. Board of Commissioners Decision, Feb 14



College Town. Lake Town. Your Town.

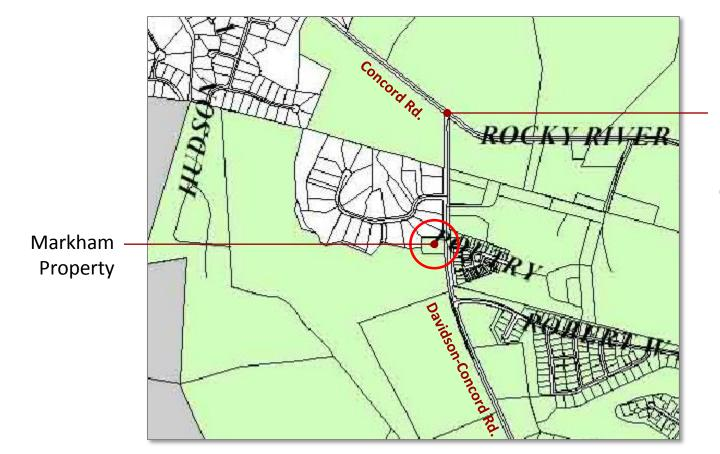
MARKHAM – PLANNING AREAS MAP (CURRENT)





College Town. Lake Town. Your Town.

MARKHAM – 2006 PLANNING AREA MAP

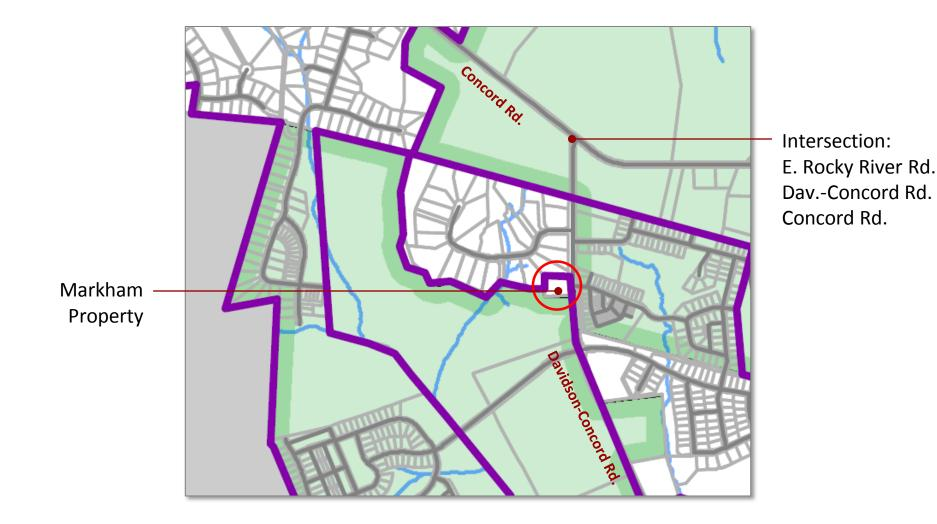


Intersection: E. Rocky River Rd. Dav.-Concord Rd. Concord Rd.



College Town. Lake Town. Your Town.

MARKHAM – 2008 PLANNING AREA MAP





College Town. Lake Town. Your Town.

MARKHAM – ANALYSIS

Staff Analysis Summary

- 1. Amendment: Staff mapping error that occurred in 2007 needs to be rectified since there was not a planning area map amendment application to change this property to Conditional. The current map amendment should also be brought into alignment with current policies in this general area since 2015 adoption of new Davidson Planning Ordinance.
- 2. Changed Conditions: Rural properties in this area were changed to Neighborhood General in 2015; this map amendment would make property consistent with others in the area by allowing it to change to Neighborhood General.



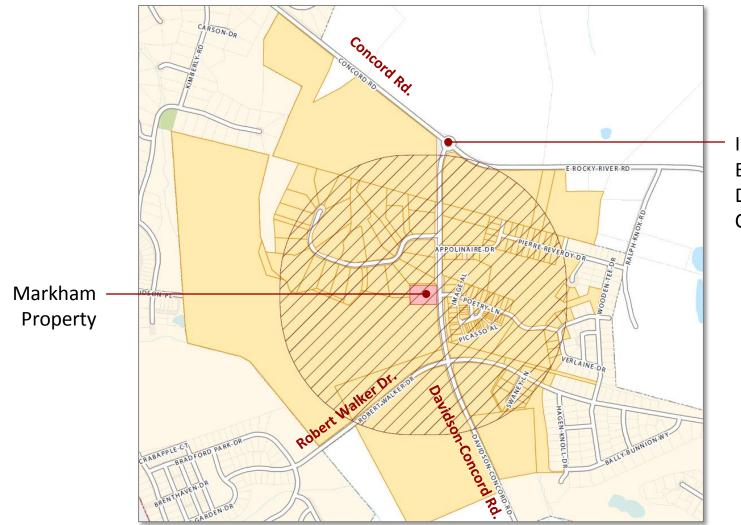
College Town. Lake Town. Your Town.

APPROVAL RECOMMENDED



College Town. Lake Town. Your Town.

MARKHAM – PROPERTY OWNERS MAILED MAP



Intersection: E. Rocky River Rd. Dav.-Concord Rd. Concord Rd.



College Town. Lake Town. Your Town.